

Economic Development and MAG

The Canada Arizona Business Council Board of Directors and Members Meeting

September 12, 2014



Transportation: To What End? Diversify the Economy!









MAP-21 Title 23, U.S.C. Sec 134 Metropolitan Planning (h) Scope of the Planning Process

- (1) In general. The metropolitan planning process for a metropolitan planning area under this section shall provide for consideration of projects and strategies that will -
 - (A) support the economic vitality of the metropolitan area, especially by enabling global competitiveness, productivity, and efficiency;

MAP-21

Moving Ahead for Progress in the 21st Century

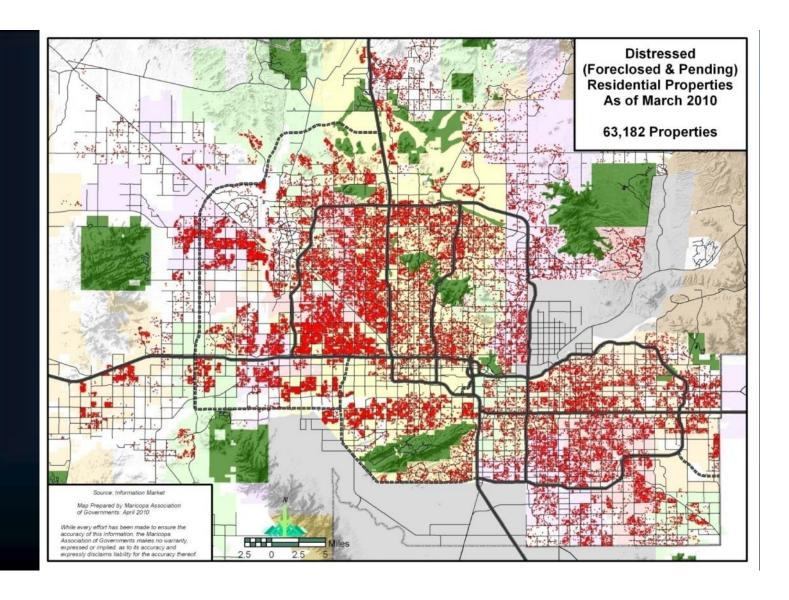
Overview of the MAG Economic Development Committee

- Formed in October 2010
- Role
 - Develop an opportunity-specific and action-oriented plan that fosters and advances infrastructure in the MAG Region, especially transportation infrastructure that would further economic development opportunities.
- Membership 30 Total Members
 - 17 local government agencies
 - 12 business representatives
 - 1 representative from the Arizona Department of Transportation.



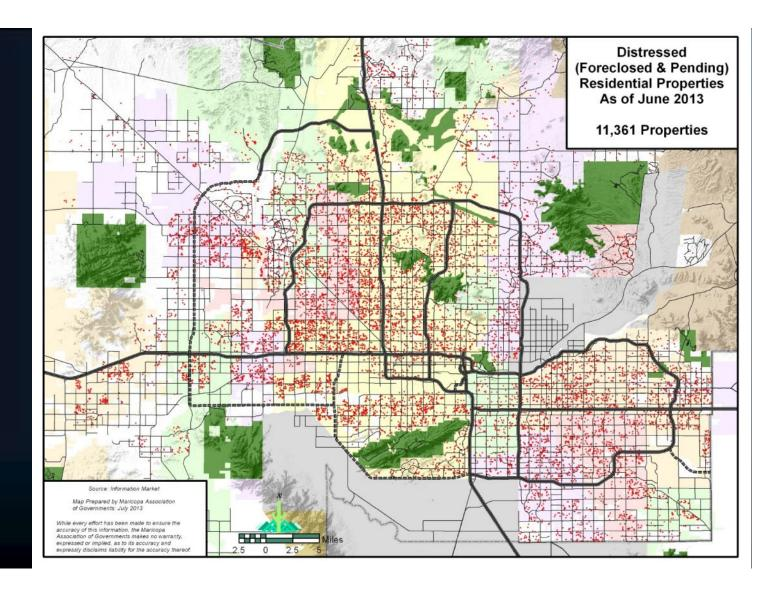
Distressed
Residential
Properties:
March 2010

Second
Worst in the
Country

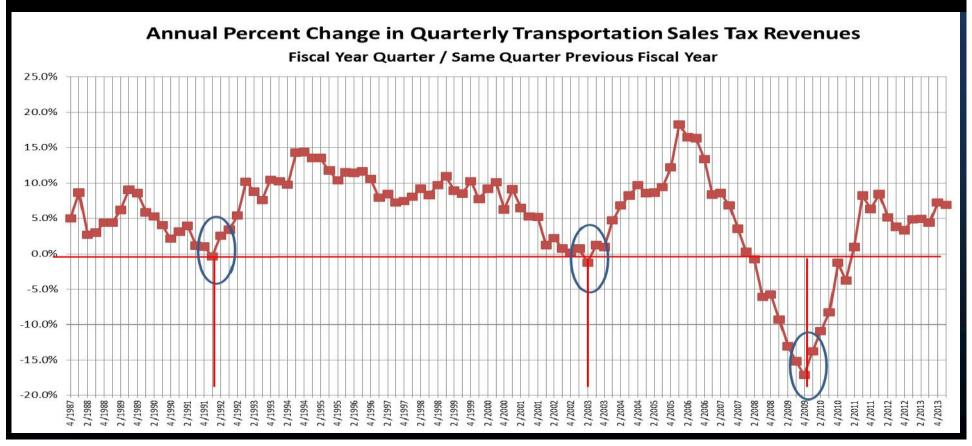


Distressed
Residential
Properties:
June 2013

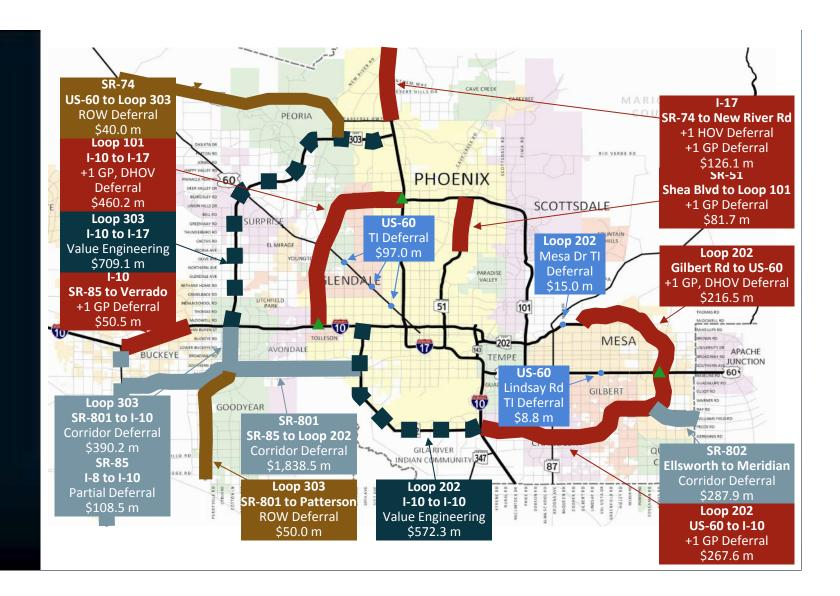
Back to Normal



Annual Percent Change in Quarterly Transportation Sales Tax Revenues




Scenario Project Changes



America's Trade Corridor

Connecting Canada, the United States, and Mexico





The Canadian Connection

The Canada Arizona Business Council Board of Directors and Members Meeting



September 12, 2014

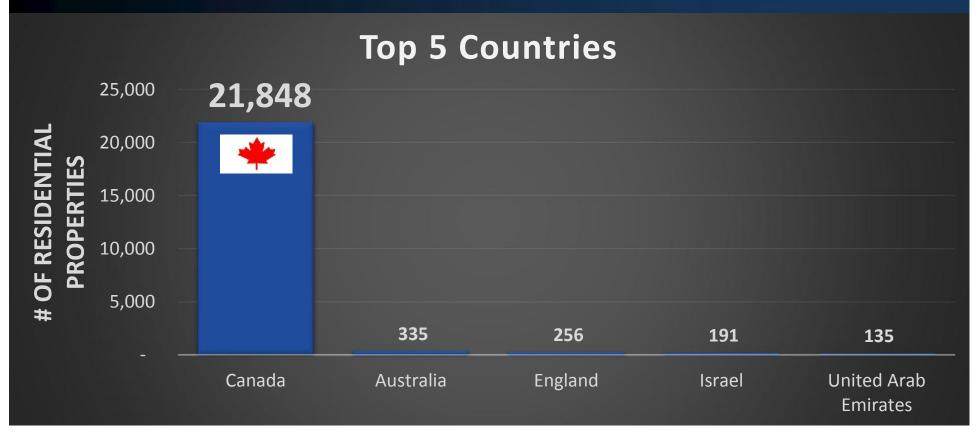
Housing Statistics : Canadian Impact

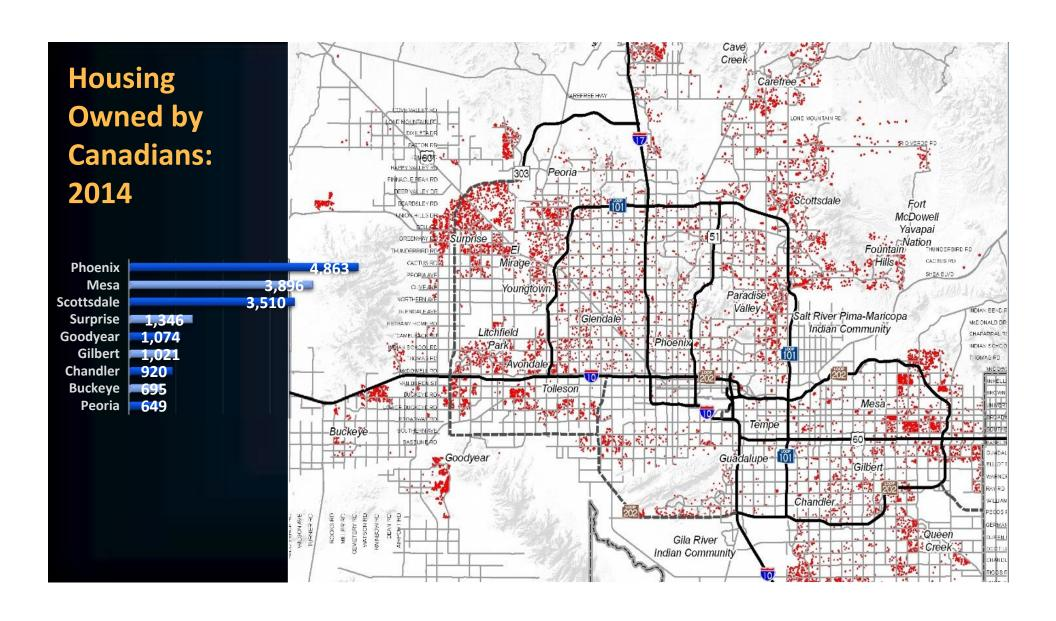
31 Percent of the 1.2 million residential properties in Maricopa County are owned as winter homes or by investors.

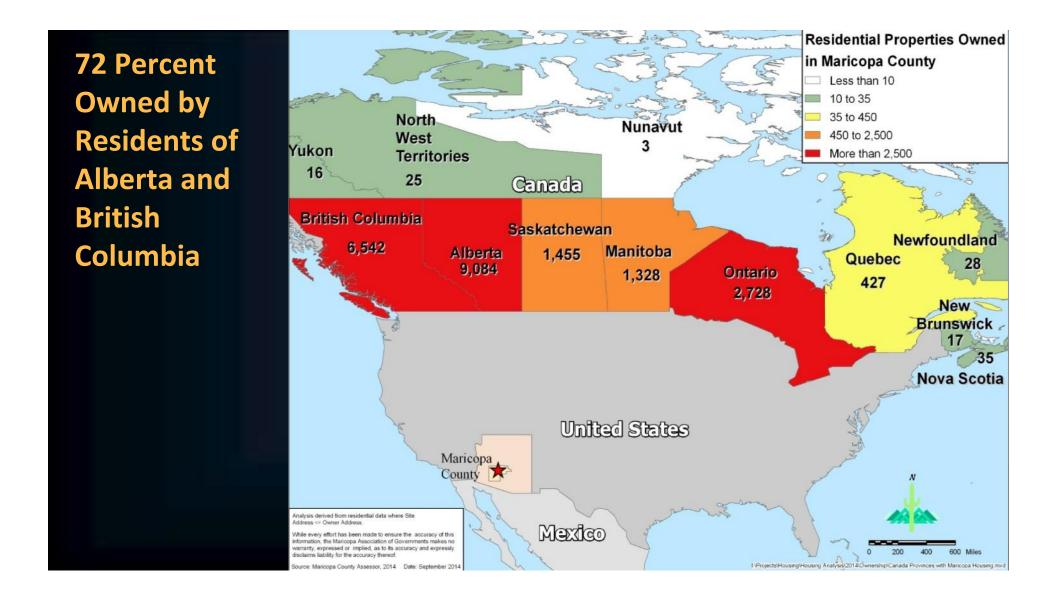
Of these 5.8 Percent are internationally owned.

Canadian residents account for 93 Percent of the internationally owned residential properties.

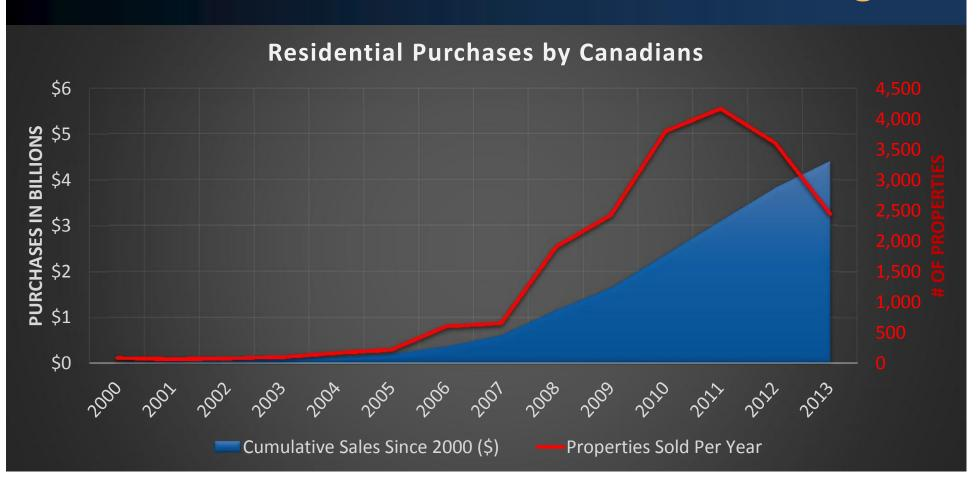
International Residential Property Ownership (Maricopa County, 2014)

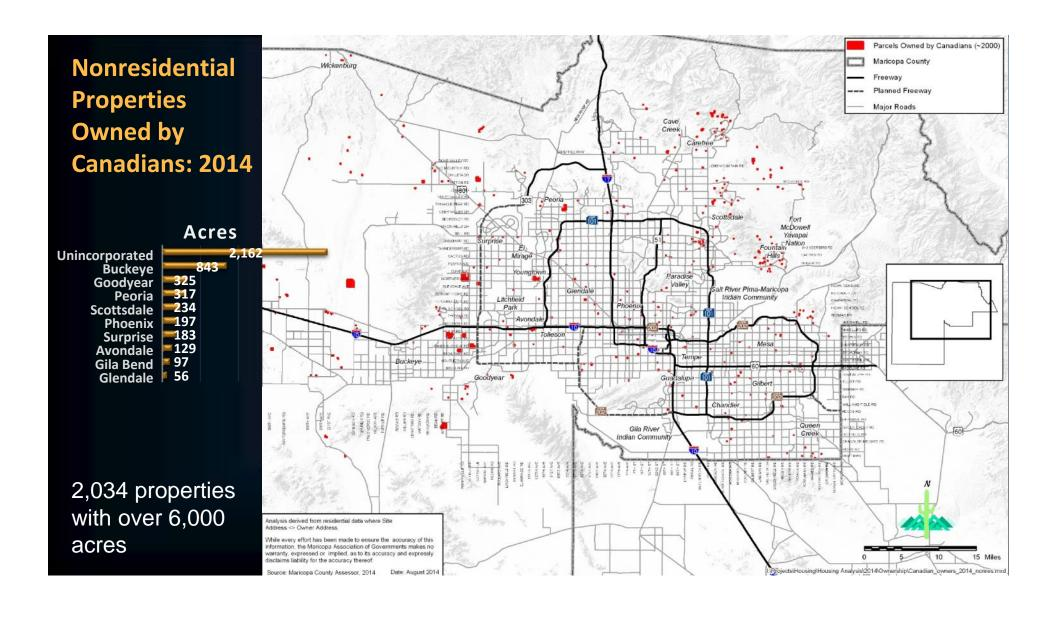






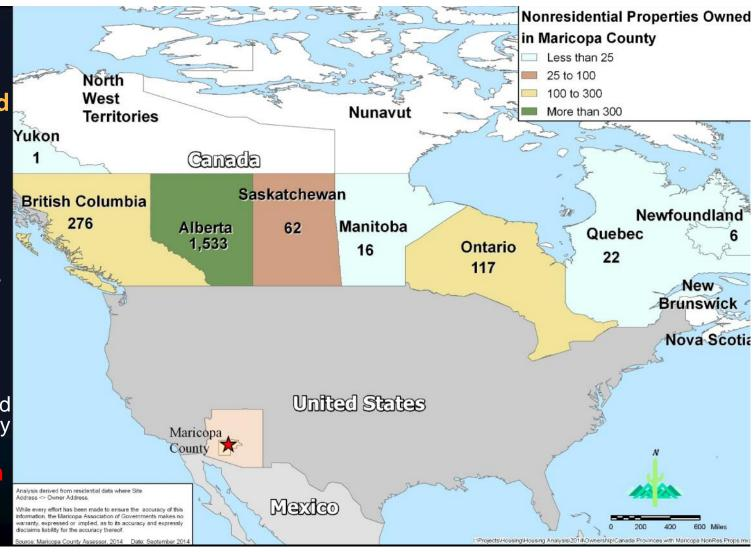
\$4.8 Billion Canadian Investment in Housing





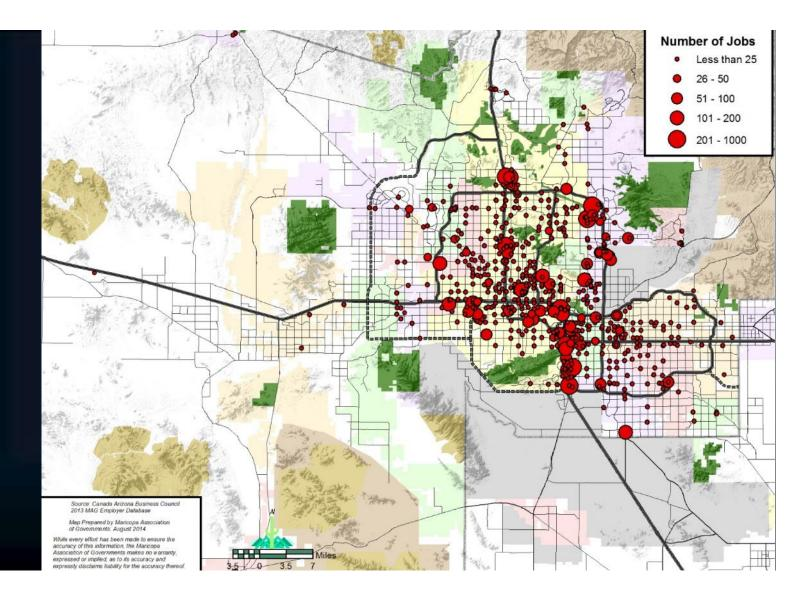
89 Percent of
Nonresidential
Properties Owned
by Alberta and
British Columbia
Residents

- Canada accounts for 90 Percent of international owned nonresidential properties
- Average assessed Value per property of \$764,451
- Almost \$7 Billion in nonresidential properties



275+
Canadian
Owned
Companies

13,400+ Employees







Tools Supporting Economic Development

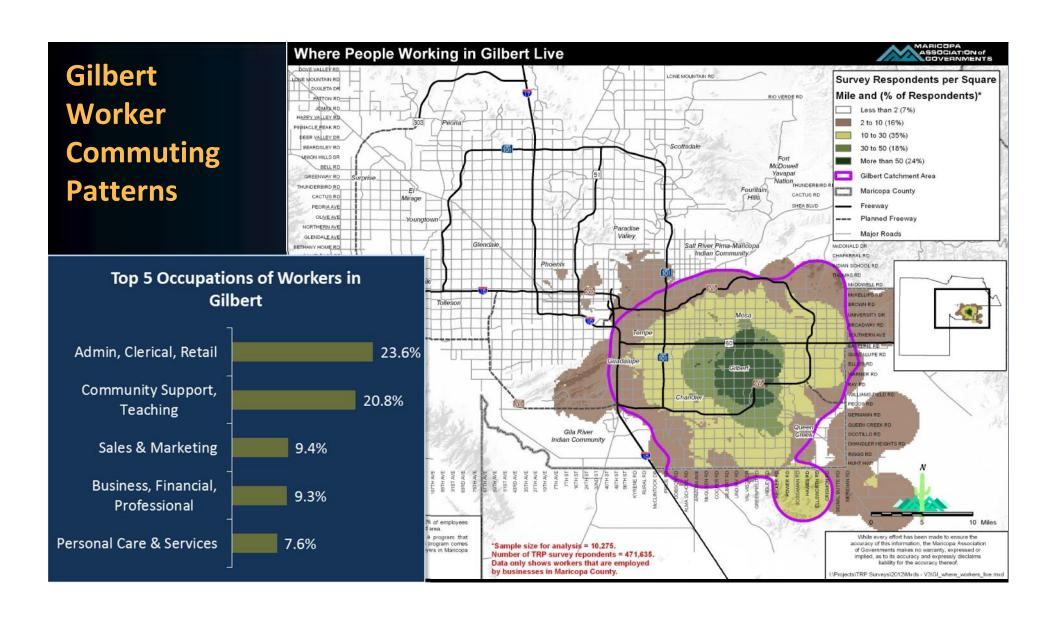
The Canada Arizona Business Council
Board of Directors and Members Meeting

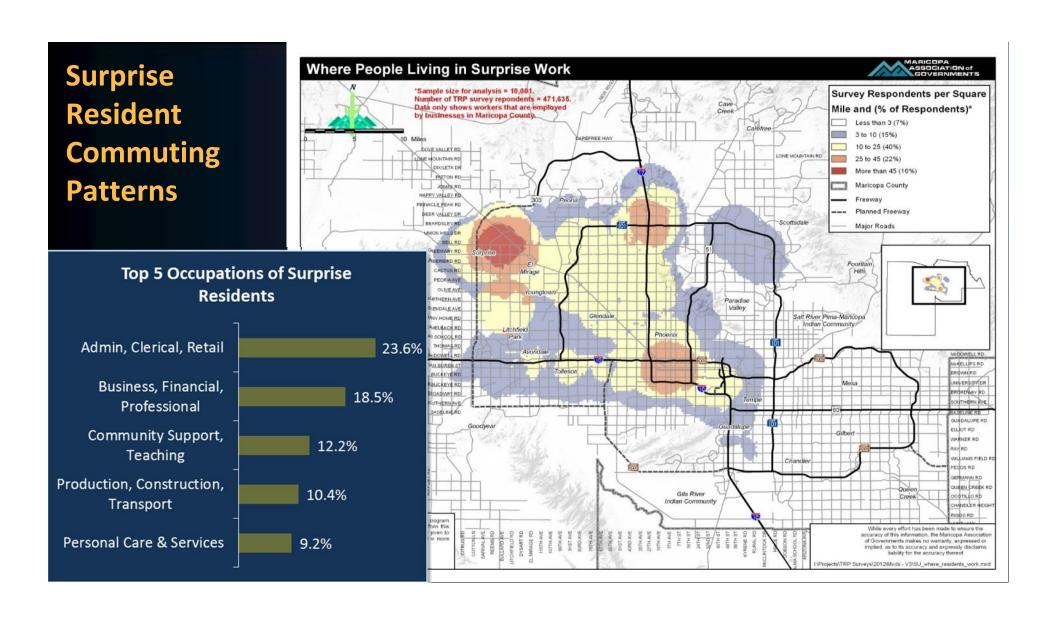


September 12, 2014

Key Economic Development and Data Research Tools

- Greater Phoenix Rising http://www.greaterphoenixrising.com/
- Interactive Mapping Tool http://ims.azmag.gov/
- Regional Data Center http://datacenter.azmag.gov/Home.aspx
- MAG Employer Database
- Maricopa County Trip Reduction Survey







HOME | DOWNLOADS | ABOUT US | LINKS | CONTACT





From a skilled labor market to attractive tax incentives: learn more about the Greater




Population & Housing growing state in the nation, with some of the lowest housing costs in the country.



Transportation system combined with light rail and transit connectivity equates to easy commutes.







GET THE FACTS

The greater Phoenix region is a dynamic, vibrant, growing area that offers businesses and residents prosperity and an enriching quality of life. This website serves as an information, data and resource center for those looking to relocate, grow or find support for their businesses, employees, or themselves.

SPECIAL REPORTS



California Comparison: The number of California companies expanding into Arizona is rising - see how Greater Phoenix stacks up.

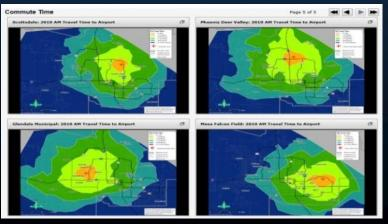


Technology: The region's entrepreneurial shirit and plentiful start-up resources incovides



www.greaterphoenixrising.com

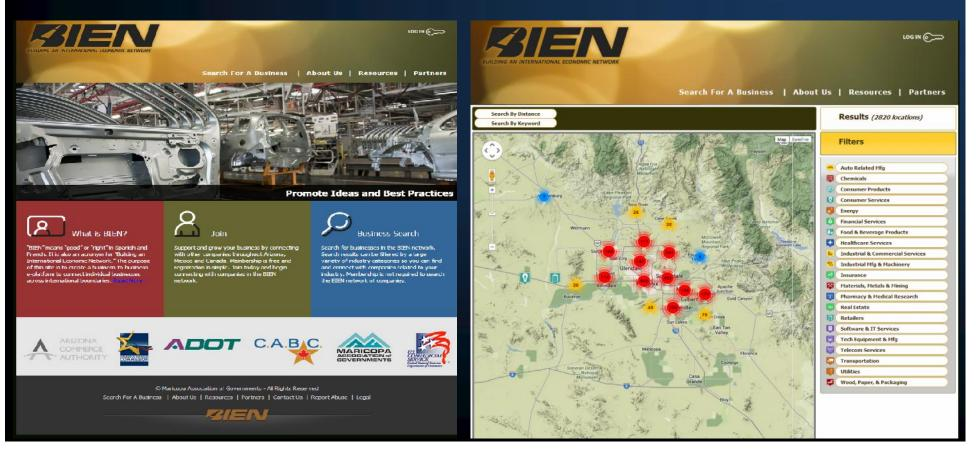




Connect – BIEN

www.connectbien.com

Building an International Economic Network



Online Mapping and Data

Enhanced (platform independent) Online mapping and analysis tool





MAG Demographic Map Viewer

The Demographic May Viewe is one of the Maricopa Association of Governments instruction macking and analysis alles, who in a velocial population and incisis data. Explore data from Centres 2019 and American Community Survey (ACS) 2008-2012.

Vien Map a CNJ Map



MAG Building Landmark Invento Viewer

Massoge Association of Consented interactive coapping and analysis after, showing Indicack data I opinion the MACC 2007 Linding I and mark Inventor Materials.

View Map a



MAG Employment Map Viewer

The Employment Map Ween is one of the Maricop. Association of Governments inherective masoing an employee sites, alreading selected employee date. Explore the 2012 Employee Database

Vien Map a



MAG Projections Map Viewer

The Projections May Viewer is one of the Manago Resociation of Covernments interactive managors assays a sink, showing secondanomic projection data. Explore the MAC 2013 Engineeronomic Projections series detailed.

View Mayors



MAG Land Use Map Viewer

The Land Use Map Vience is one of the Maricopa Association of Governments into active mapping and studysis sites, allowing land use data. Explore the MAO 2010 Existing and Fotons Land Use discusses.

View Map s



MAG Bikeways Map Viewer

The Increasy was viewer is one of the Macongs Association of Covernments interactive mapping area shoung bristly-designated briggle rapidhes data I optore the MACL 7002 Discounts datasets

View Map a

http://ims.azmag.gov/

